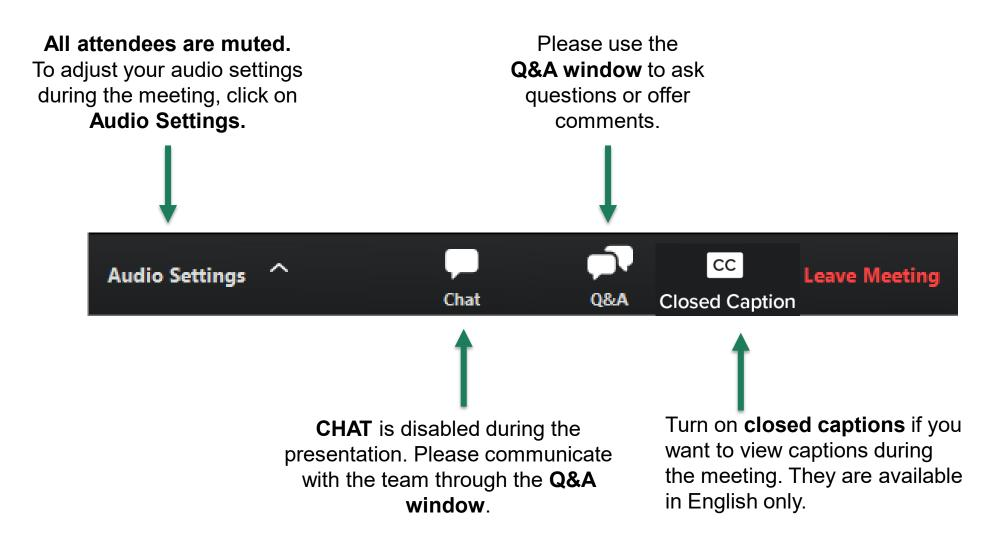




Montlake Project Monthly Construction Update

March 13, 2024

How to participate in the webinar



Agenda

- Current and
 upcoming work
- How to stay
 informed
- Comments and questions





Major project elements

The Montlake Project will improve transportation for motorized and nonmotorized travel along the SR 520 corridor, including:

- A new eastbound bridge
- Montlake lid

WSDOT

- HOV and bus laneOn and off ramps
- Bicycle and pedestrian bridge and connecting pathways



June/July 2024 – HOV direct access ramps will open to the public.



HOV direct access ramps work zone



HOV direct access ramps (Jan 23)

July 2024 – Bicycle and Pedestrian Bridge over SR 520 connecting Lake Washington Boulevard to East Park Drive will be open to the public.



Visualization of bicycle and pedestrian bridge



Bicycle and pedestrian bridge deck (Jan. 23)


July 2024 – The Bill Dawson Trail will be connected to the pathway on the east and west sides of Montlake Boulevard through the shared-use tunnel. The trail will extend to the Bicycle and Pedestrian Bridge.



West entrance to the tunnel under Montlake Boulevard (Oct. 18)

<u>July 2024</u> – Complete sidewalks, trails, and landscaping on the Montlake lid and open it to the public.



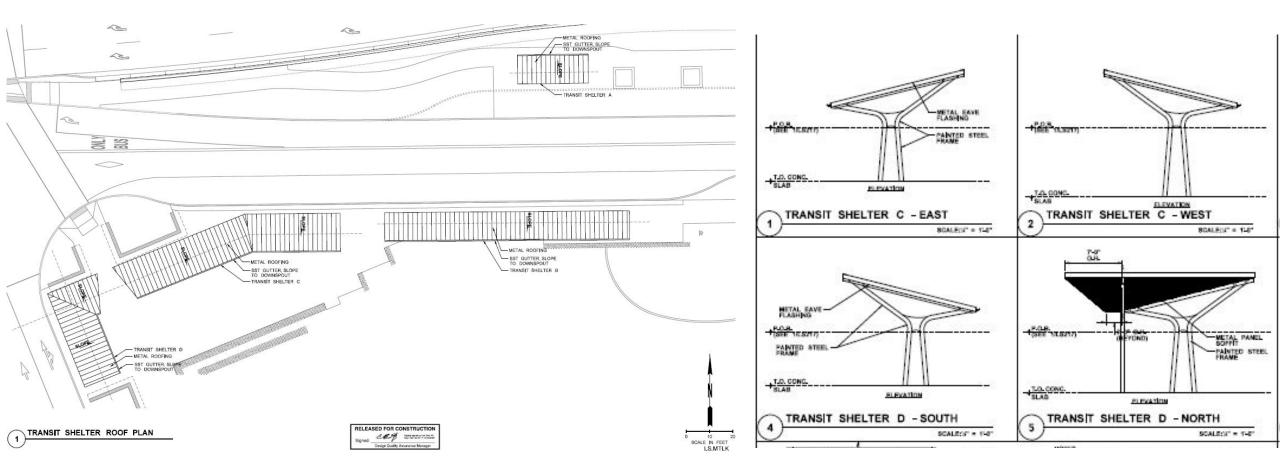


Montlake lid – west end (Jan. 23)





Project Milestone: Lid Transit Canopies











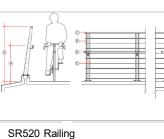
Montlake Boulevard

Lake Washington Blvd. 24th Ave & HOV lighting



Bicycle and pedestrian bridge construction









Achilea spp. (Yarrow) 3'-4' ht



Agropyron spicatum (Bluebunch Wheatgrass) 1,5'-4' ht



Onion) 1-3' ht



Allium cernuum (Nodding 0.5'-3' ht.

Clarkia amoena (Godetia 'Farewell to Spring') Coreopsis lanceolata (Lance-leaf Coreopsis) 2'ht

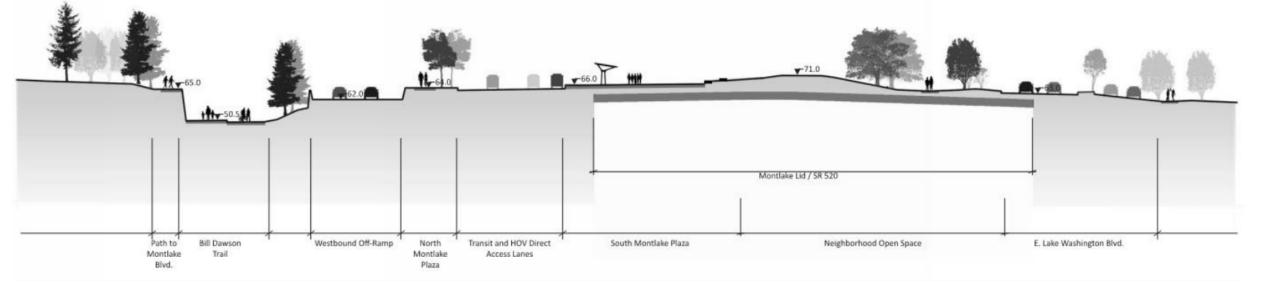
Note: Examples of fixtures only. Items may vary.



Spring 2024 Project Milestones


Cross section of Montlake lid, looking east







Arboretum ramp removal

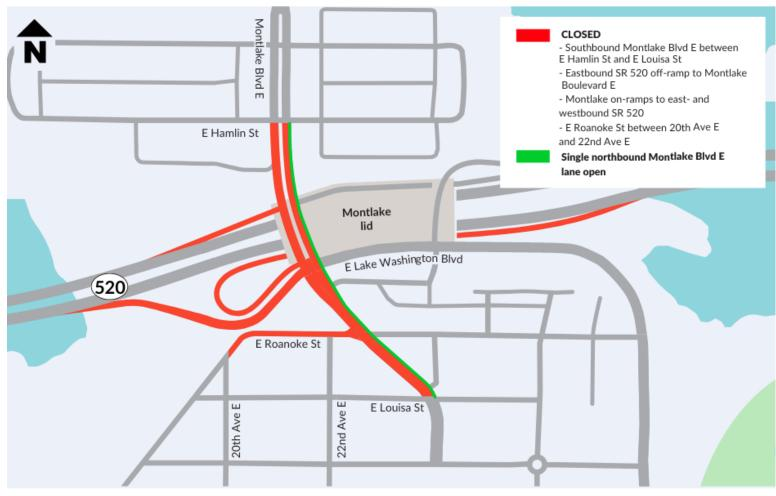


Removal of the old Arboretum ramp began the week of Feb. 12 and continues through the end of March.



Upcoming closure: SR 520 & Roanoke

Montlake closure: 10 p.m. Friday, March 22 to 5 a.m. Monday, March 25



March 22 – 25 full closure of:

- Southbound Montlake Boulevard from E. Hamlin Street to E. Louisa Street
- E. Roanoke Street between E. Louisa Street and Montlake Boulevard
- Montlake Boulevard on-ramp to Westbound SR520
- Eastbound SR 520 off-ramp and on-ramp at Montlake Boulevard

What to expect: Noise and vibration

- Different types of equipment result in different levels and kinds of noise and vibration.
- Electronic noise and vibration meters record levels throughout the project area.
- Vibration monitors collect data in the field and immediately alert the project team when readings are outside the set tolerances.
- Nighttime construction has stricter rules for noise levels and equipment use.
- We've received a Major Public Project Construction Noise Variance (MPPCNV) permitting higher than normal decibel levels between the hours of 10 p.m. and 7 a.m.

Our 24-hour hotline, **206-775-8885**, is the best way to report noise and vibration concerns and to have questions addressed in the moment.

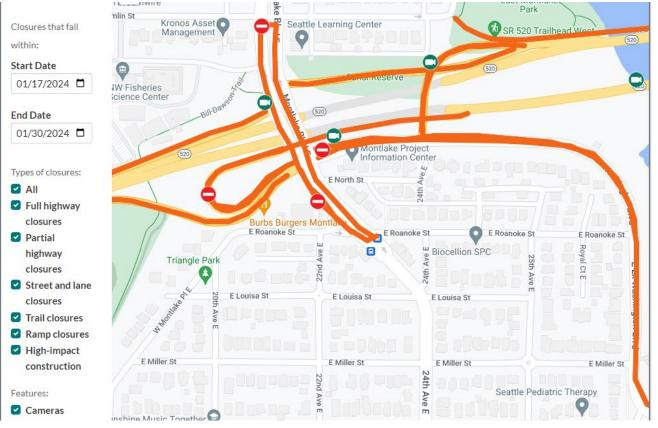
- Crews may work 24 hours a day, seven days a week throughout construction.
- Typical work hours for the loudest work:
 - 7 a.m. to 10 p.m. weekdays
 - 9 a.m. to 10 p.m. weekends and holidays
 - Impact pile driving has stricter work hours and will occur:
 - 8 a.m. to 5 p.m. weekdays
 - 9 a.m. to 5 p.m. weekends
- Independent noise monitors will be present for night work to ensure compliance with specified noise levels.

Visit the SR 520 Construction Corner to view the MPPCNV, read up on the allowable nighttime decibel levels, or read our weekly noise report: <u>www.sr520construction.com/ManagingConstructionEffects</u>



How to stay informed

- Call our 24-hour hotline: 206-775-8885
- Email us with questions: sr520bridge@wsdot.wa.gov
- Visit the Montlake Project website: <u>https://bit.ly/520montlake_program</u>
- Visit the SR 520 Construction Corner to learn more about upcoming construction: <u>www.sr520construction.com</u>
- Follow us on Twitter: <u>@wsdot_520</u>
- Sign up to receive our email updates at sr520bridge@wsdot.wa.gov
- Watch construction in "real time" on construction cameras: <u>http://bit.ly/520cams</u>
- Participate in our online meetings and events



Example of Construction Corner map



Comments and questions?

